LIGO-Virgo-KAGRA Open Data

Jonah Kanner LIGO Lab, Caltech







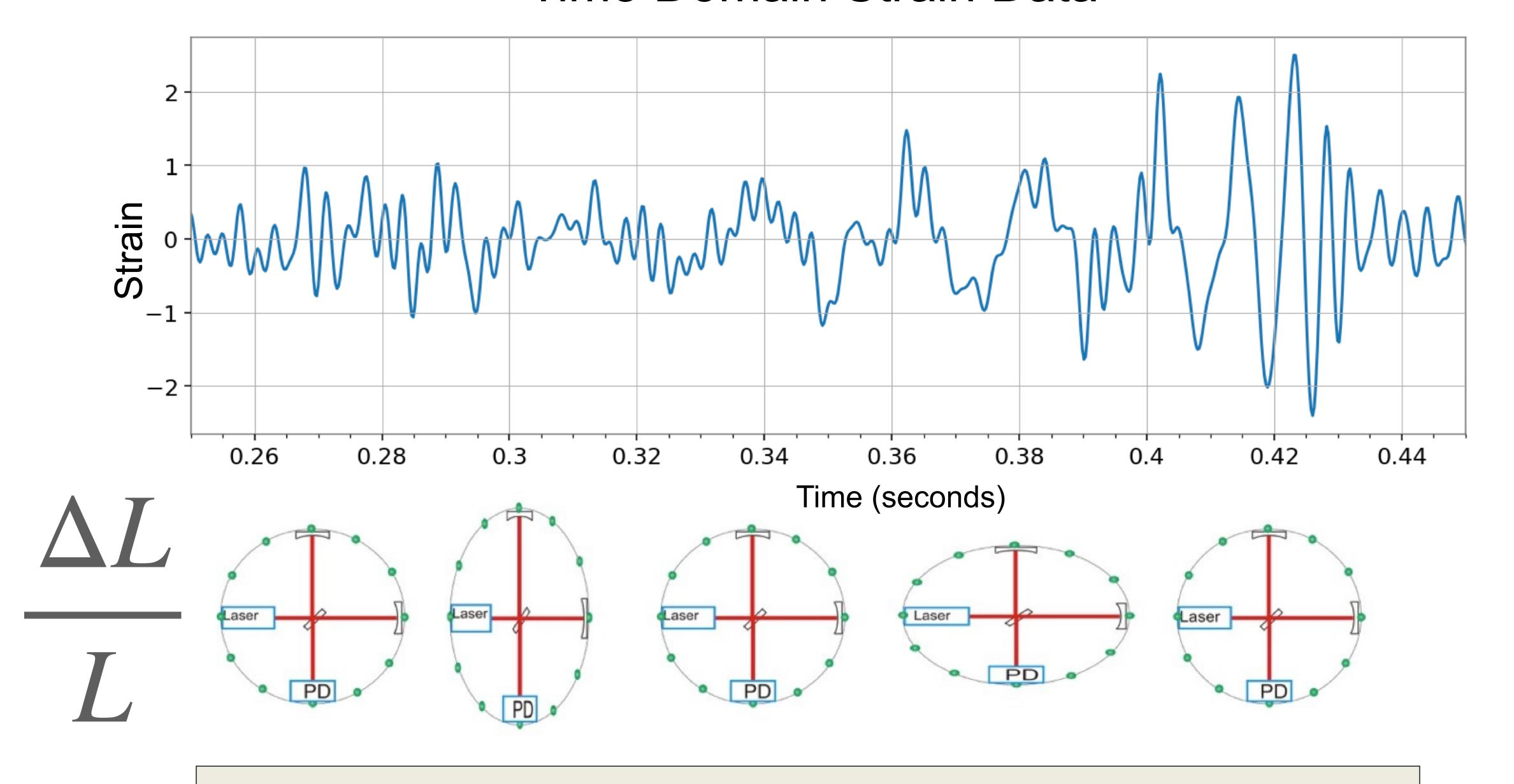
gwosc.org

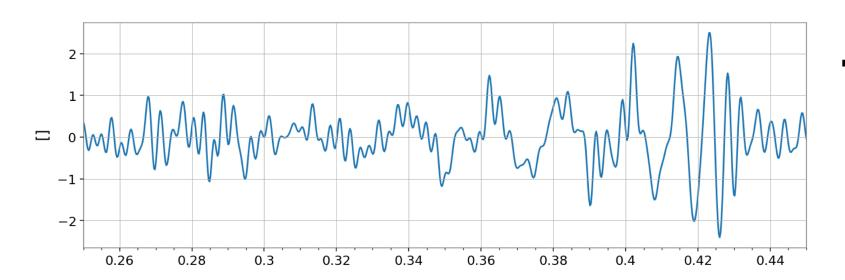
Data
Documentation
Tutorials
Software
Segment Lists

Web Apps

Strain data

Time Domain Strain Data





Time Domain Strain Data

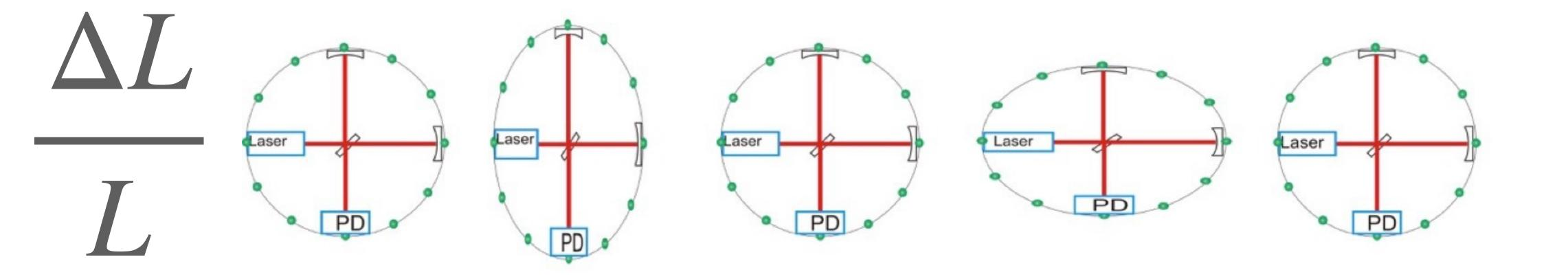
Time-series data

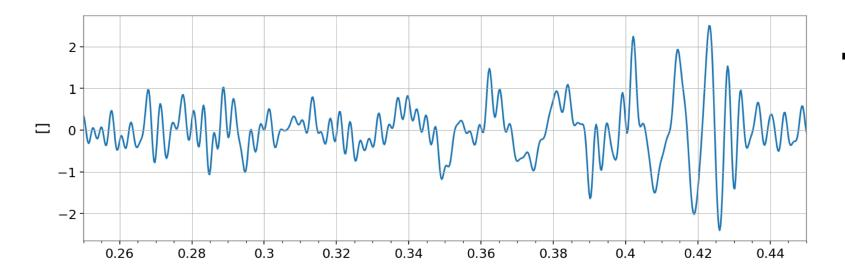
Data sets span months or years

A few TB per year

Detections last for seconds or less

Detections are hidden in noise





Time Domain Strain Data



SoftwareX

Volume 13, January 2021, 100658



Original software publication

Open data from the first and second observing runs of Advanced LIGO and Advanced Virgo

Rich Abbott ¹ M, Thomas D. Abbott ², Sheelu Abraham ³, Fausto Acernese ^{4 5}, Kendall Ackley ⁶, Carl Adams ⁷, Rana X. Adhikari ¹, Vaishali B. Adya ⁸, Christoph Affeldt ^{9 10}, Michalis Agathos ^{11 12}, Kazuhiro Agatsuma ¹³, Nancy Aggarwal ¹⁴, Odylio D. Aguiar ¹⁵, Amit Aich ¹⁶, Lorenzo Aiello ^{17 18}, Anirban Ain ³, Ajith Parameswaran ¹⁹, Gabrielle Allen ²⁰, Annalisa Allocca ²¹, Paul A. Altin ⁸...

John Zweizig ¹

Show more 🗸

THE ASTROPHYSICAL JOURNAL

SUPPLEMENT SERIES

OPEN ACCESS

Open Data from the Third Observing Run of LIGO, Virgo, KAGRA, and GEO

R. Abbott¹, H. Abe², F. Acernese^{3,4}, K. Ackley⁵ D, S. Adhicary⁶, N. Adhikari⁷ R. X. Adhikari¹ D, V. K. Adkins⁸, V. B. Adya⁹, C. Affeldt^{10,11} + Show full author list

Published 2023 July 28 • © 2023. The Author(s). Published by the American Astronomical Society.

The Astrophysical Journal Supplement Series, Volume 267, Number 2

Citation R. Abbott et al 2023 ApJS 267 29

DOI 10.3847/1538-4365/acdc9f

Published papers describe each data set

```
H-H1_GWOSC_4KHZ_R1-1268903496-32.txt
# Gravitational wave strain for GW200322_091133-v1 for H1
# This file has 4096 samples per second
# starting GPS 1268903496 duration 32
-7.1980900594956013e-21
-6.8433397262034073e-21
-1.7612990400426759e-20
-9.4267311704874265e-21
-6.1983141016039667e-21
-1.3240125547300500e-20
-1.2532010942962005e-20
-1.6986963728113432e-20
-1.4093840416373476e-20
-9.5227443608221438e-21
-1.9064670104960347e-20
 1 6122006160160277~ 20
```

Formats:

HDF5

1 6122006160160277 20

```
H-H1_GWOSC_4KHZ_R1-1268903496-32.txt
# Gravitational wave strain for GW200322 091133-v1 for H1
# This file has 4096 samples per second
# starting GPS 1268903496 duration 32
-7.1980900594956013e-21
-6.8433397262034073e-21
-1.7612990400426759e-20
-9.4267311704874265e-21
-6.1983141016039667e-21
-1.3240125547300500e-20
-1.2532010942962005e-20
-1.6986963728113432e-20
-1.4093840416373476e-20
-9.5227443608221438e-21
-1.9064670104960347e-20
```

Sample Rate

16384 Hz or

4096 Hz

6122006160160277~ 20

```
H-H1_GWOSC_4KHZ_R1-1268903496-32.txt
# Gravitational wave strain for GW200322_091133-v1 for H1
# This file has 4096 samples per second
# starting GPS 1268903496 duration 32
-7.1980900594956013e-21
-6.8433397262034073e-21
-1.7612990400426759e-20
-9.4267311704874265e-21
-6.1983141016039667e-21
-1.3240125547300500e-20
-1.2532010942962005e-20
-1.6986963728113432e-20
-1.4093840416373476e-20
-9.5227443608221438e-21
-1.9064670104960347e-20
```

Start time

Time measured in GPS seconds

```
H-H1_GWOSC_4KHZ_R1-1268903496-32.txt
# Gravitational wave strain for GW200322_091133-v1 for H1
# This file has 4096 samples per second
# starting GPS 1268903496 duration 32
-7.1980900594956013e-21
-6.8433397262034073e-21
-1.7612990400426759e-20
-9.4267311704874265e-21
-6.1983141016039667e-21
-1.3240125547300500e-20
-1.2532010942962005e-20
-1.6986963728113432e-20
-1.4093840416373476e-20
-9.5227443608221438e-21
 1.9064670104960347e-20
  Z122006160160277
```

Strain values at each sample time

Time between samples

$$\Delta t = 1/f_s$$

GPS

Time

- Number of seconds from Jan 6, 1980 UTC
- Used by GPS satellites
- Convenient time convention for computers
- Conversion tool: gwosc.org/gps

UTC/GPS Time Converter

Change either box and the other responds immediately.

UTC 2024-04-05T22:17:24

Universal Time <u>ISO8601</u>

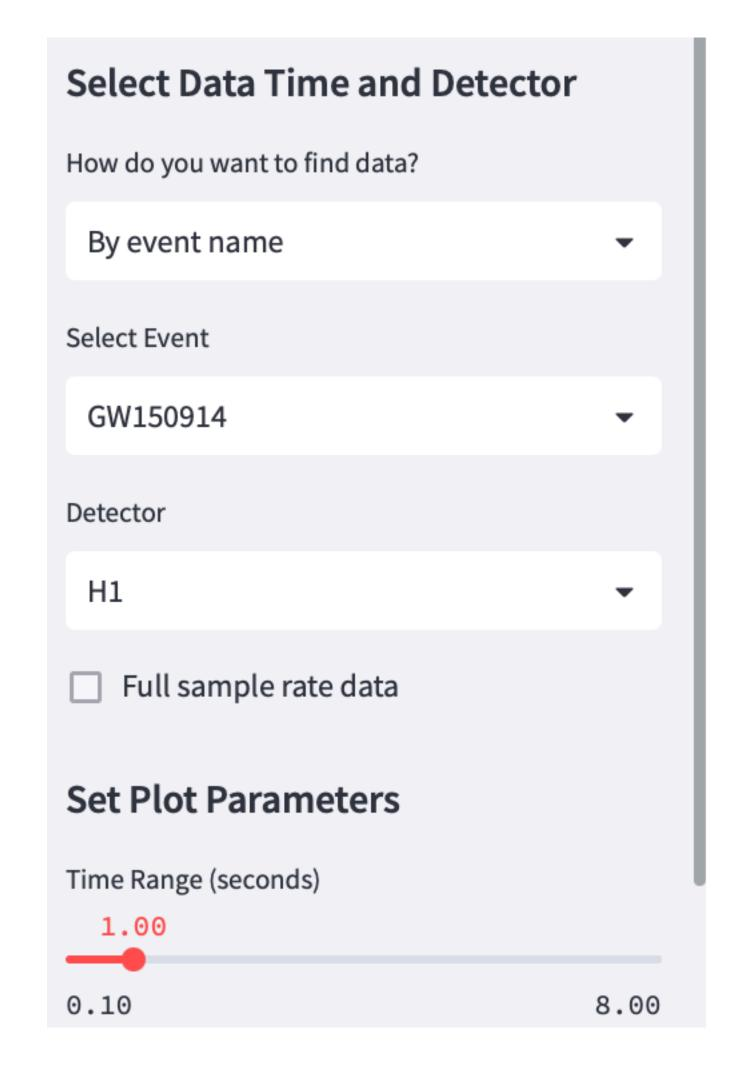
GPS Time 1396390662

OK

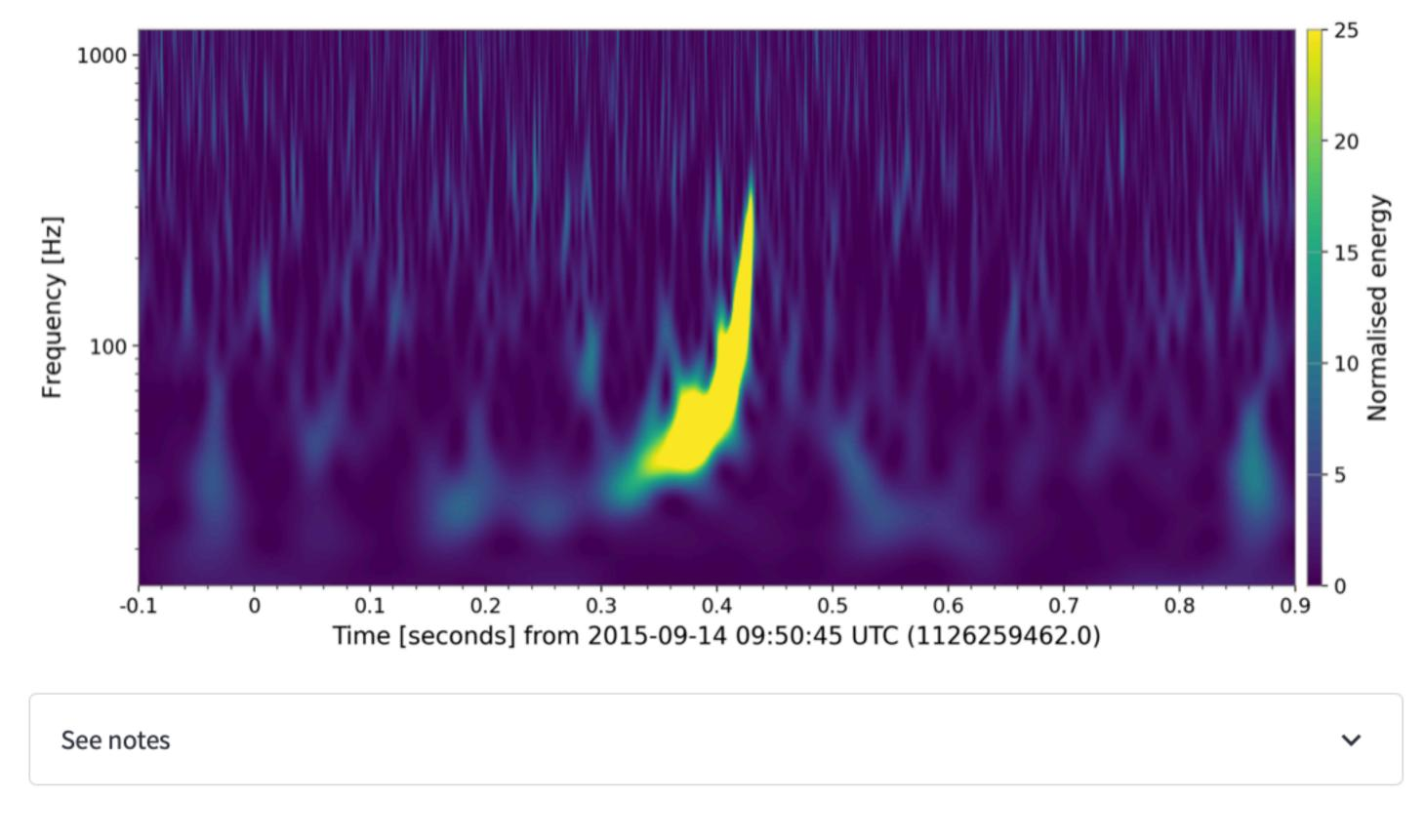
Current time

Explore Strain: GW Quickview App

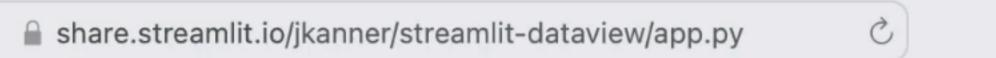
https://gw-quickview.streamlit.app/



Q-transform



About this app





Select Data Time and Detector

How do you want to find data?

By event name

X

Select Event

GW151012 -

Detector

H1 -

Full sample rate data

Set Plot Parameters

Time Range (seconds)

0.44

Gravitational Wave Quickview

- Use the menu at left to select data and set plot parameters
- Your plots will appear below

GW151012

GPS: 1128678900.4

Mass 1: 23.2 M_☉

Mass 2: 13.6 M_☉

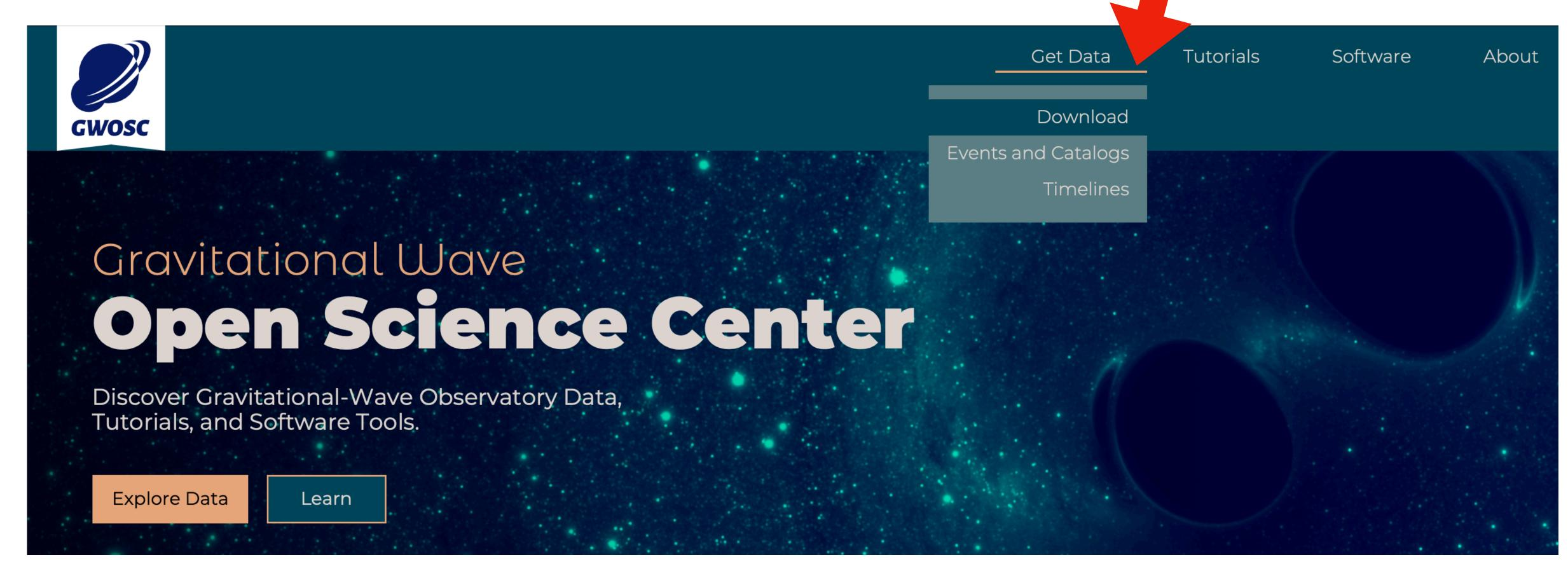
Network SNR: 10

Event page: https://gw-osc.org/eventapi/html/event/GW151012

Loading data...done!

1) Point & Click

1) Point & Click



1) Point & Click



1) Point & Click

Dataset: O3b_4KHZ_R1

GPS Time Interval: [1256655618, 1269363618]

Detector: H1

Note:

- Each file covers a 4096-second period, with strain data at either 16kHz or downs pled to 4 kHz.
- The time of the beginning of the file is shown as 'GPS start time', and is linked time time time time showing which parts of the tile have science-mode data.
- The last column of the table shows the percentage of each file that has data
- For instructions on downloading many files, see the <u>Automatic Download</u>.

Timeline	UTC	Mbytes	HDF5	Frame	Percent
1256660992	2019-11-01T16:29:34	50.4 MB	HDF5	<u>Frame</u>	40.2
1256665088	2019-11-01T17:37:50	124.3 MB	HDF5	<u>Frame</u>	100.0
1256669184	2019-11-01T18:46:06	124.3 MB	HDF5	<u>Frame</u>	100.0

1) Point & Click

2) Python Client

1) Point & Click

2) Python Client

```
>>> from gwosc.locate import get_urls
>>> get_urls('L1', 968650000, 968660000)
['https://gwosc.org/archive/data/S6/967835648/L-L1_L0SC_4_V1-968646656-4096.hdf5',
   'https://gwosc.org/archive/data/S6/967835648/L-L1_L0SC_4_V1-968650752-4096.hdf5',
   'https://gwosc.org/archive/data/S6/967835648/L-L1_L0SC_4_V1-968654848-4096.hdf5',
   'https://gwosc.org/archive/data/S6/967835648/L-L1_L0SC_4_V1-968658944-4096.hdf5']
```

1) Point & Click

2) Python Client

3) Direct load w/ gwpy

1) Point & Click

2) Python Client

3) Direct load w/ gwpy

```
>>> from gwpy.timeseries import TimeSeries
>>> data = TimeSeries.fetch_open_data('L1', start, end)
```

1) Point & Click

2) Python Client

3) Direct load w/ gwpy

4) Extended release: NDS2 & CVMFS

```
from gwpy.timeseries import TimeSeries
data = TimeSeries.fetch('L1:ISI-GND_STS_ITMY_Z_BLRMS_30M_100M',
start=1266624018, end=1266624618, host='nds.gwosc.org')
```

4) Extended release: NDS2 & CVMFS

CVMFS available on Open Science Grid & other computer clusters

1) Point & Click

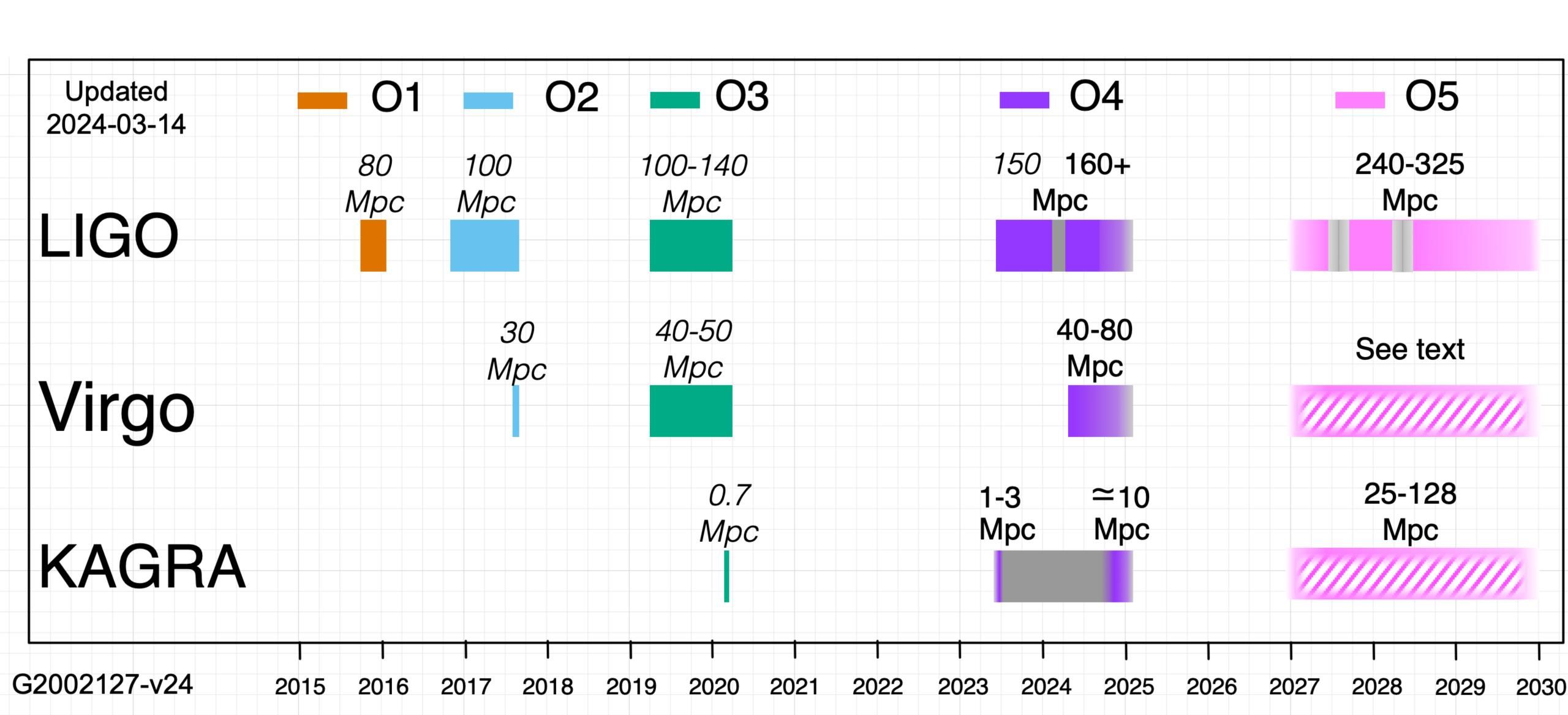
2) Python Client

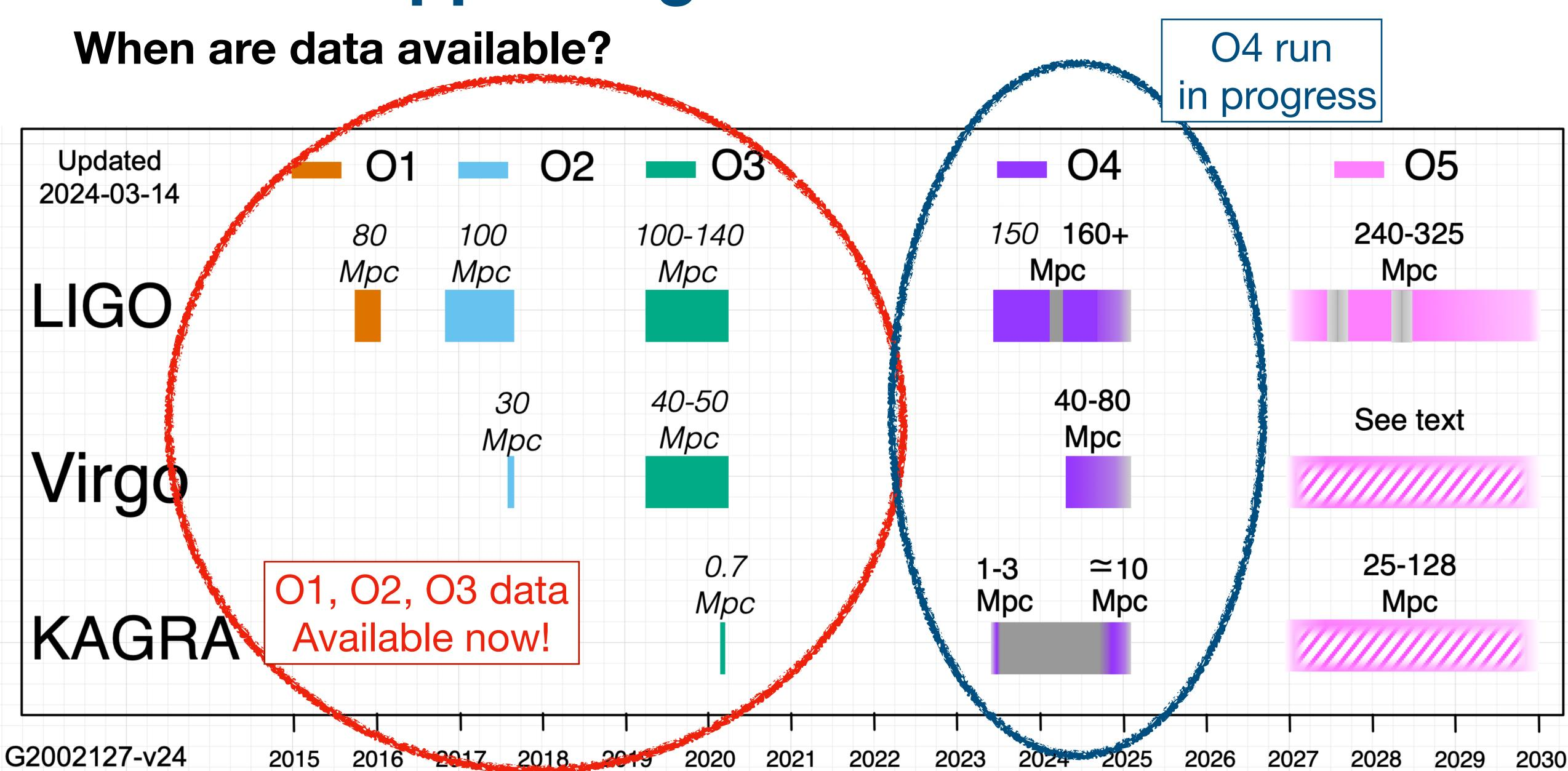
3) Direct load w/ gwpy

4) Extended release: NDS2 & CVMFS

When are data available?

When are data available?

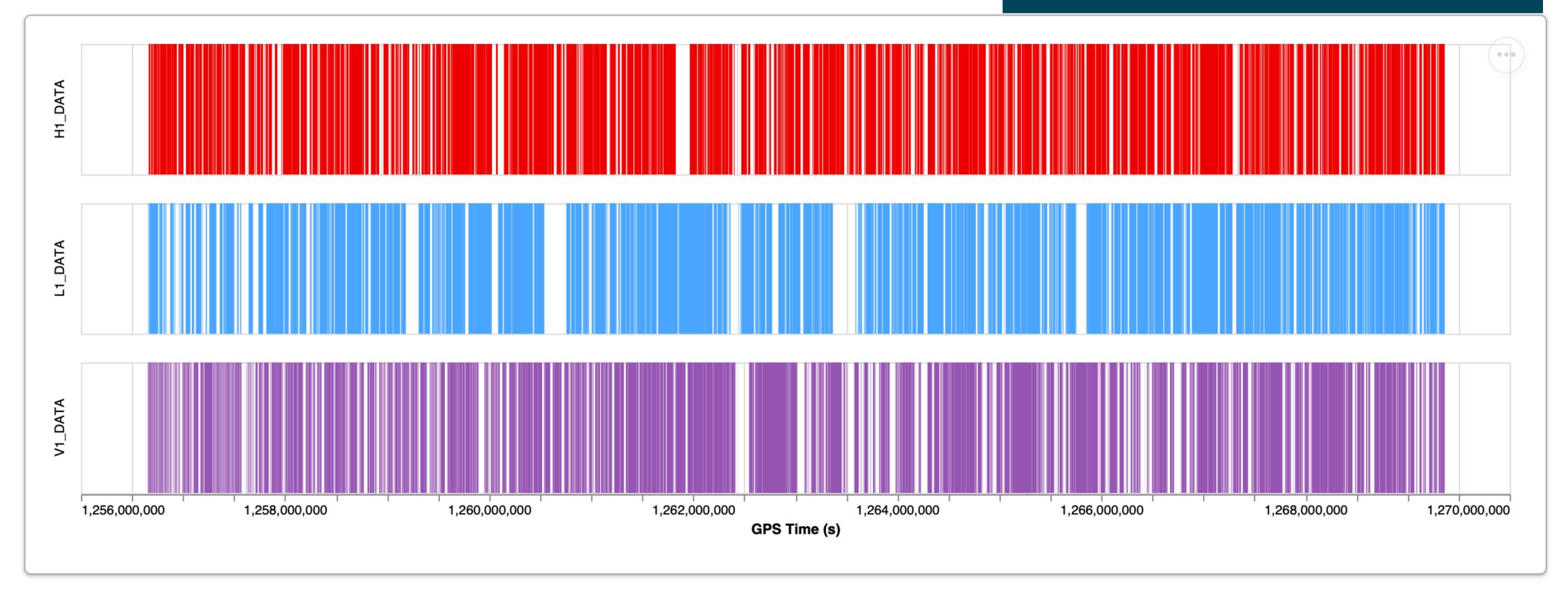




When are data available?

gwosc.org/timeline

Timeline O3b



Event Catalogs

What events has LIGO/Virgo/KAGRA seen?


Event Catalogs

What events has LIGO/Virgo/KAGRA seen?

- Each "event" is a compact object merger
 - Mergers of black holes or neutron stars

Observed for seconds or less

Around 90 detections so far





Gravitational Wave Open Science Center

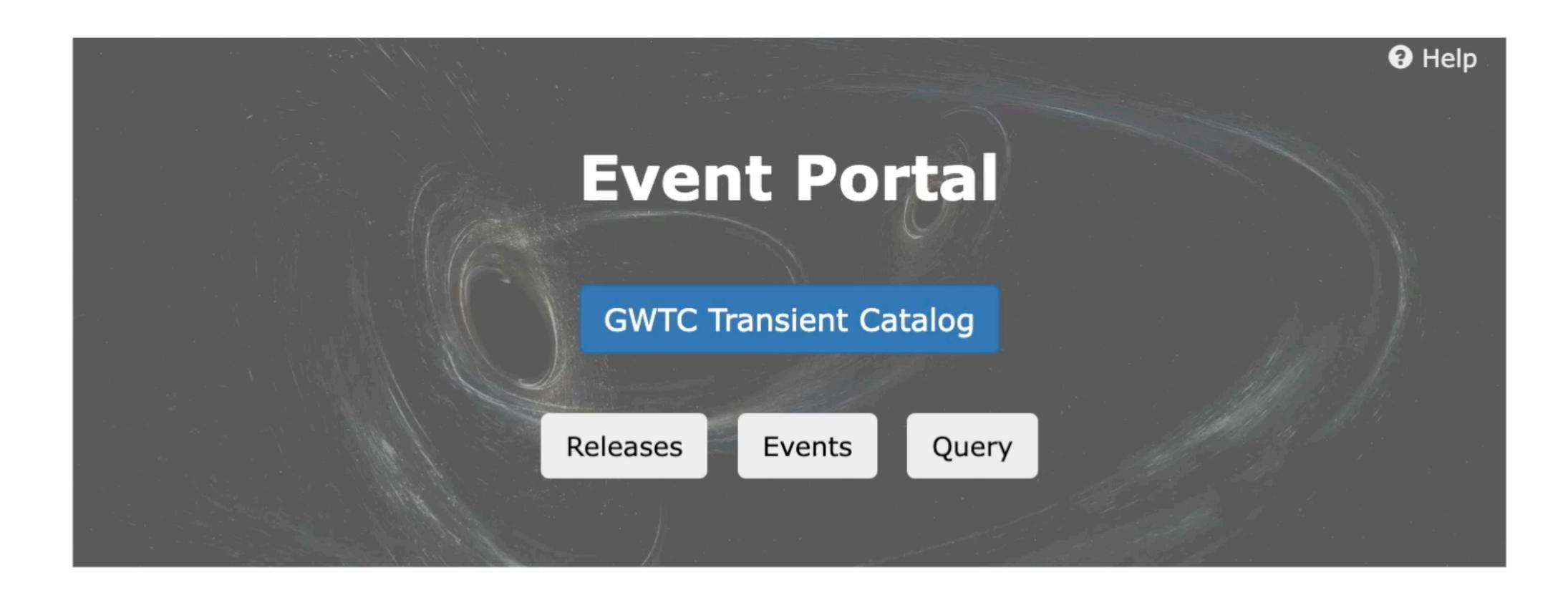


Data →

Software - Online Tools -

Learning Resources -

About GWOSC▼



	Event Name:					
		The (partial) name o	f the event, e.g. GW	150914		
Event Query	Release:	GWTC-1-margin GWTC-1-confide O1_O2-Prelimin O3_Discovery_P	ent ary			
		Restrict search to a	Catalog Release			
	i Mass 1 Range:	0	00	Mass 2Range:	0	00
	Total MassRange:	0	00	Final Mass Range:	0	00
	Chirp MassRange:	0	00	DetectorFrame Chirp	0	00
	Range.			Mass Range:		
	 Distance 	0	00	Redshift	0	00
	(Mpc) Range:			Range:		
	Network SNR Range:	0	00	i χ _{eff} Range:	-1	1
	false Alarm Rate Range:	0	00	P _{astro} Range:	0	1

IGWN Catalogs

Event Portal

List of Events Data Product

Name	Version	Release	GPS	Mass 1 (M _☉)	Mass 2 (M _☉)	Network SNR	Distance (Mpc)	X eff	Total Mass (M _☉)	Chirp M
GW200322_091133	v 1	GWTC-3-confident	1268903511.3	+48 34 ₋₁₈	+16.8 14.0 _{-8.7}	+1.7 6.0 _{-1.2}	+7000 3600 ₋₂₀₀₀	+0.45 0.24 _{-0.51}	+37 55 ₋₂₇	+15.7 15.5 _{-3.7}
GW200316_215756	∨l	GWTC-3-confident	1268431094.1	+10.2 13.1 _{-2.9}	+1.9 7.8 _{-2.9}	+0.4 10.3 _{-0.7}	+470 1120 ₋₄₄₀	+0.27 0.13 _{-0.10}	+7.2 21.2 _{-2.0}	+0.€ 8.75 _{-0.5}
GW200311_115853	∨l	GWTC-3-confident	1267963151.3	+6.4 34.2 _{-3.8}	+4.1 27.7 _{-5.9}	+0.2 17.8 _{-0.2}	+280 1170 ₋₄₀₀	+0.16 -0.02 _{-0.20}	+5.3 61.9 _{-4.2}	+2.4 26.6 _{-2.0}
GW200308_173609	v 1	GWTC-3-confident	1267724187.7	+11.2 36.4 _{-9.6}	+7.2 13.8 _{-3.3}	+0.5 7.1 _{-0.5}	+2700 5400 ₋₂₆₀₀	+0.17 0.65 _{-0.21}	+10.9 50.6 _{-8.5}	+4.8 19.0 _{-2.8}
GW200306_093714	v 1	GWTC-3-confident	1267522652.1	+17.1 28.3 _{-7.7}	+6.5 14.8 _{-6.4}	7.8 _{-0.6}	+1700 2100 ₋₁₁₀₀	+0.28 0.32 _{-0.46}	+11.8 43.9 _{-7.5}	+3.5 17.5 _{-3.0}
GW200302_015811	v 1	GWTC-3-confident	1267149509.5	+8.7 37.8 _{-8.5}	+8.1 20.0 _{-5.7}	+0.3 10.8 _{-0.4}	+1020 1480 ₋₇₀₀	+0.25 0.01 _{-0.26}	+9.6 57.8 _{-6.9}	+4.7 23.4 _{-3.0}
GW200225_060421	v1	GWTC-3-confident	1266645879.3	+5.0 19.3 _{-3.0}	+2.8 14.0 _{-3.5}	+0.3 12.5 _{-0.4}	+510 1150 ₋₅₃₀	+0.17 -0.12 _{-0.28}	+3.6 33.5 _{-3.0}	+1.5 14.2 _{-1.4}
GW200224_222234	v1	GWTC-3-confident	1266618172.4	+6.9 40.0 _{-4.5}	+5.0 32.5 _{-7.2}	+0.2 20.0 _{-0.2}	+490 1710 ₋₆₄₀	+0.15 0.10 _{-0.15}	+7.2 72.2 _{-5.1}	+3.2 31.1 _{-2.6}
GW200220_124850	v1	GWTC-3-confident	1266238148.1	+14.1 38.9 _{-8.6}	+9.2 27.9 _{-9.0}	+0.3 8.5 _{-0.5}	+2800 4000 ₋₂₂₀₀	+0.27 -0.07 _{-0.33}	+17 67 ₋₁₂	+7.3 28.2 _{-5.1}
GW200220_061928	VÌ	GWTC-3-confident	1266214786.7	*40 87 ₋₂₃	+26 61 ₋₂₅	+0.4 7.2 _{-0.7}	+4800 6000 ₋₃₁₀₀	+0.40 0.06 _{-0.38}	+55 148 ₋₃₃	+23 62 ₋₁₅

Event Catalogs

Event Portal

GW200129_065458

Documentation Release: GWTC-3-confident Event UID: GW200129_065458-v1 Names: GW200129_065458 GPS: 1264316116.4 UTC Time: 2020-01-29 06:54 GraceDB: S200129m GCN: Notices · Circulars Timeline: Query for segments DOI: https://doi.org/10.7935/b024-1886

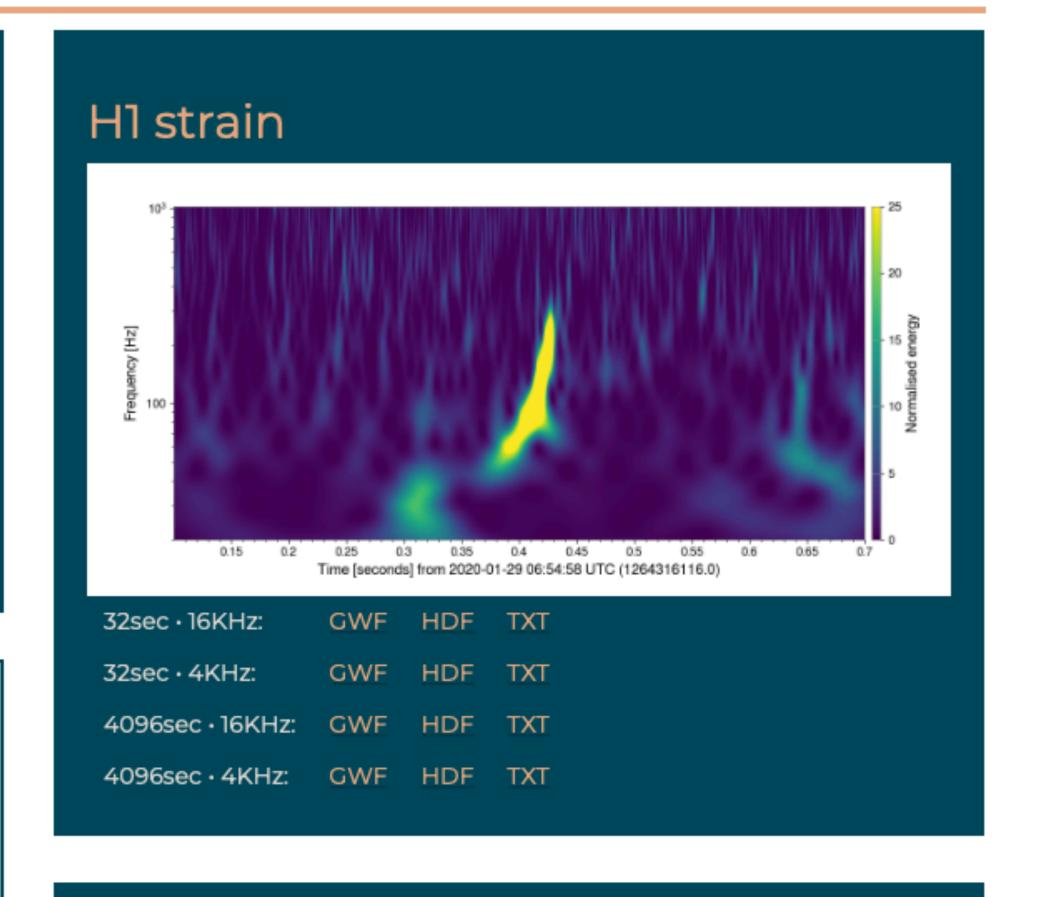
Data sourced from frame channels.

FrameChannels: [H1:DCS-CALIB_STRAIN_CLEAN_SUB60HZ_C01, L1:DCS-CALIB_STRAIN_CLEAN_SUB60HZ_C01, V1:Hrec_hoft_16384Hz]

Data sourced from frame types:

FrameTypes: [H] HOFT CLEAN SUB60HZ C01.L1 HOFT CLEAN SUB60HZ C01.VIOnline]

Single Event Data Product



Software and Tools





0

Select Data Time and Detector

X

 \vee

How do you want to find data?

By event name

Select Event



Detector

H1 ~

Full sample rate data

Set Plot Parameters

Time Range (seconds)

0.10 8.00

Whitened and band-passed data

Whiten?

Gravitational Wave Quickview

- Use the menu at left to select data and set plot parameters
- Your plots will appear below

GW170608

GPS: 1180922494.5

Mass 1: 11.0 M_☉

Mass 2: 7.6 M_☉

Network SNR: 15

Event page: https://gwosc.org/eventapi/html/event/GW170608

Loading data...done!


Raw data


Software

gwosc.org/software

© PyCBC

- IGWN Conda Software Distribution
 - —> install full LVK software stack
- PyPY (pip) also possible in many cases

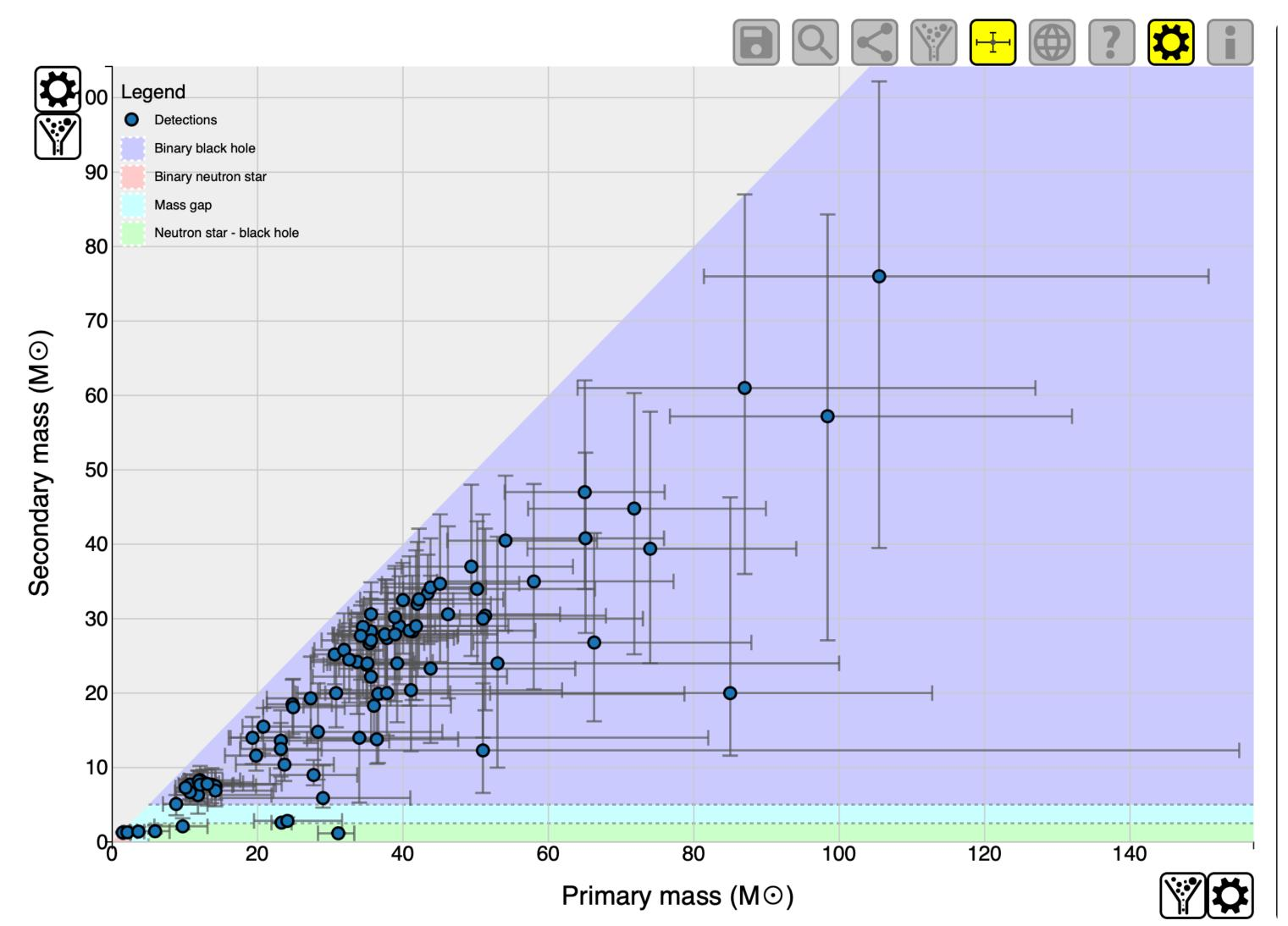




Web Apps gwosc.org/interactive

- List of apps for GW data
- Plotting tools, games, phone apps

Cardiff University GW Catalog Plotting App



Get help! ask.igwn.org

- Discussion forum
- Post questions (and answers!)
- Use it for this workshop!



category.

Data Analysis







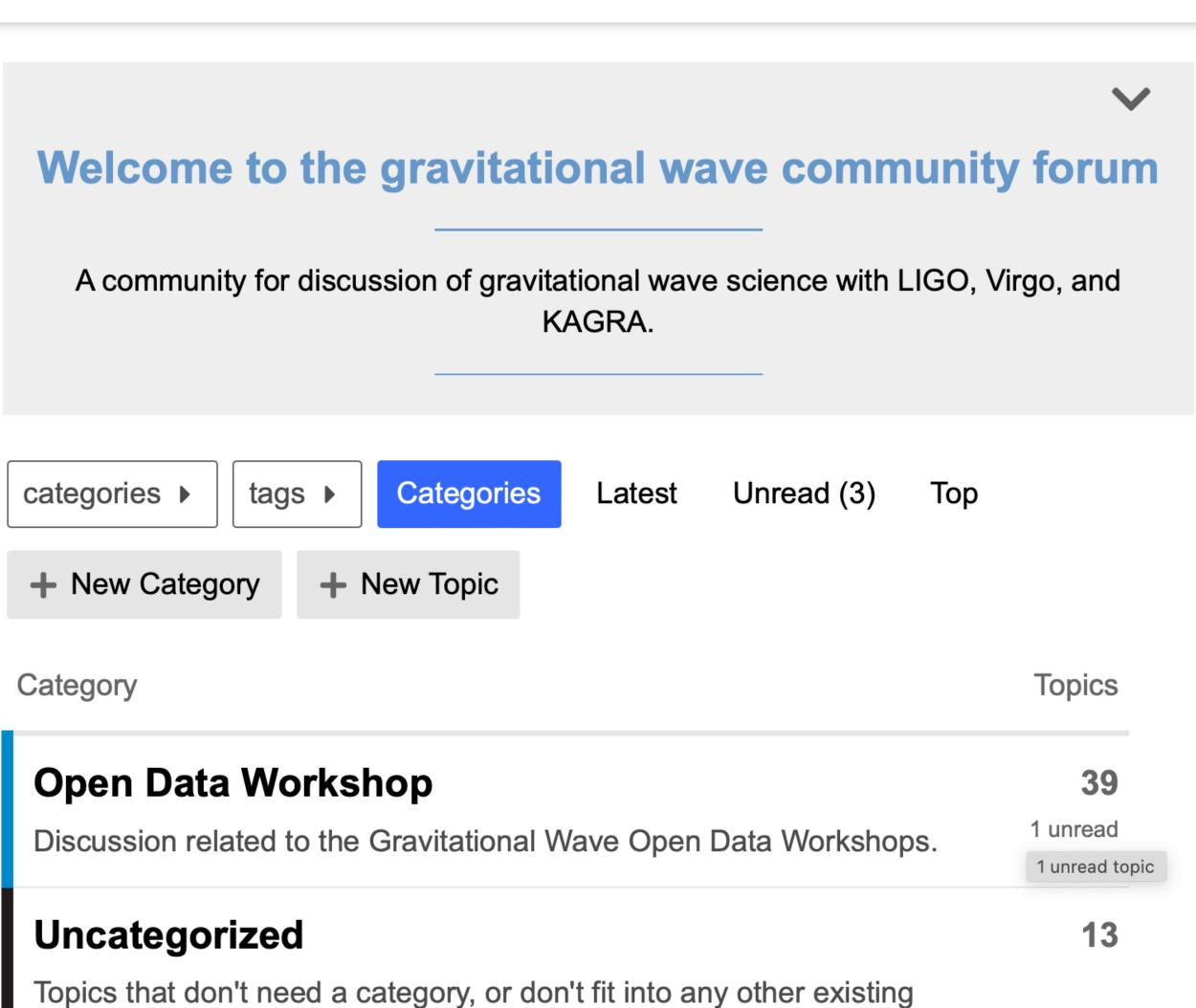




61

2 unread





Post technical questions about working with gravitational wave data,

debugging software, and signal processing.



Summary

Gravitational Wave Open Science Center

Discover Gravitational-Wave Observatory Data, Tutorials, and Software Tools.

Explore Data

Learn

Find times when data are available
Download strain data
Browse catalogs of events
and more

gwosc.org

Event Viewer App

 $m_1[M_{\odot}]$

Visualize event parameters & waveforms

